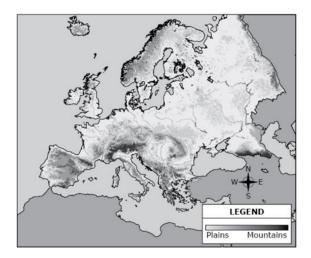
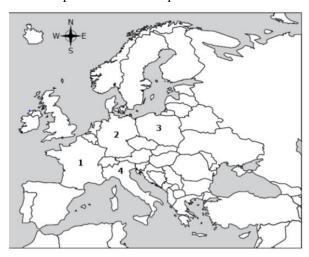
Name: _	Date:	Period: _	
	Goography of Europa Study Guida		

Use the map below to answer question #1.



- 1. Which list identifies the locations of the European geographic features in order from north to south?
- A) Alps, English Channel, Scandinavian Peninsula, Mediterranean Sea
- B) English Channel, Mediterranean Sea, Scandinavian Peninsula, Alps
- C) Mediterranean Sea, Scandinavian Peninsula, English Channel, Alps
- D) Scandinavian Peninsula, English Channel, Alps, Mediterranean Sea
- 2. Which religion uses the Koran or Quran as its holy book?
- A) Buddhism
- B) Christianity
- C)Islam
- D)Judaism
- . After 1986, Chernobyl, Ukraine, was abandoned. What caused the people to abandon this city?
- A) The nuclear power plant exploded and radiation levels were unsafe.
- B) The people were being persecuted by soldiers of the Soviet Union.
- C) The Chernobyl river was diverted so there was no drinking water.
- D) The area was under water because of the construction of a dam.

Use the map below to answer questions 4 and 5.



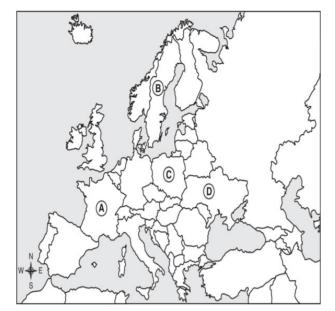
- 4. Which description accurately locates Germany on the map?
- A) It is southeast of 1.
- B) It is northwest of 2.
- C)I t is between 1 and 3.
- D) It shares a border with 4.
- 5. Which number marks the nation of Italy?
- A) 1
- B) 2
- C) 3
- D) 4

Use the chart below to answer question 6.

## Population Density and Temperatures in Russia

City	Population (in millions)	Average Winter Temperature
Moscow	12.063	14°F
St. Petersburg	4.984	21°F
Yekaterinburg	1.5	4°F

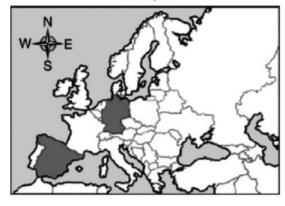
- 6. Which conclusion can BEST be drawn from the information in the chart?
- A)Fewer people live in regions where the climate is coldest.
- B)More people can work in regions where the climate is coldest.
- C)Most regions have the same weather so the population is not affected.
- D)Most regions have the same population distribution due to cooler climates



7. Which letter shows the location of Ukraine?

- A) A
- B) B
- C) C
- D) D

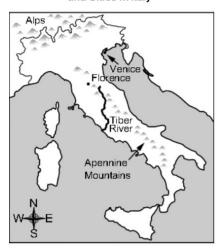
Еигоре



8. Which two countries are shaded on the map?

- A)Belgium and Italy
- B)Germany and Spain
- C)France and Germany
- D)Belgium and Ukraine

## Some Physical Features and Cities in Italy



- 9. Which is one <u>trade</u> advantage that the city of Venice *MOST LIKELY* has over Florence?
- A) It has easy access to inland dams.
- B) It has easy access to coastal ports and shipping routes.
- C) Goods can be transported easily along the desert.
- D) Goods can be transported easily across mountain trails.
- 10. What has been a unique challenge for Europe as a region?
- A)the diversity of languages
- B)the similarities of businesses
- C)the development of universities
- D)the creation of a writing system
- 11. Which set identifies the three major religions in Europe?
- A) Judaism, Christianity, Islam
- B)Christianity, Shintoism, Islam
- C)Judaism, Hinduism, Confucianism
- D)Confucianism, Hinduism, Shintoism

## Geography of Europe Almost There Assessment Part 2: Constructed Response

Tare Er constructed hesponse
Be able to answer these questions in complete sentences.
1. Why is acid rain in Germany a threat to the food supply?
Explain how location affects access to seas and oceans for the United Kingdom and Russia.
Explain how access to seas and oceans affects how people in the United Kingdom and in Russia trade. Support your answer with one example for each country.
Explain how the religions that Chava, Emma, and Ilham observe are similar in origin.
Explain one religious belief that Chava, Emma, and Ilham share.
Write a short dialogue among Chava, Emma, and Ilham discussing three facts about how they worship.